

# The Developing and Expanding Nation

**Timeline Cards** 





This work is licensed under a Creative Commons Attribution-NonCommercial-ShareAlike 4.0 International License. You are free:

to Share—to copy, distribute, and transmit the work to Remix—to adapt the work

Under the following conditions:

Attribution—You must attribute the work in the following manner:

This work is based on an original work of the Core Knowledge® Foundation (<u>www.coreknowledge.org</u>) and the additions from the Louisiana Department of Education, made available through licensing under a Creative Commons Attribution-NonCommercial-ShareAlike4.0 International License. This does not in any way imply that the Core Knowledge Foundation or the Louisiana Department of Education endorses this work. Noncommercial—You may not use this work for commercial purposes.

Share Alike—If you alter, transform, or build upon this work, you may distribute the resulting work only under the same or similar license to this one.

With the understanding that:

For any reuse or distribution, you must make clear to others the license terms of this work. The best way to do this is with a link to this web page:

#### https://creativecommons.org/licenses/by-nc-sa/4.0/


Copyright © 2024 the Louisiana Department of Education for the additions to CKHG and the Core Knowledge Foundation for its predecessor work CKHG.

#### www.coreknowledge.org

All Rights Reserved.

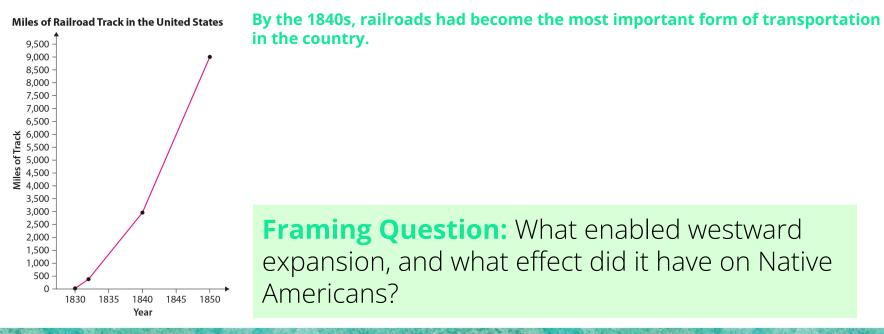
Core Knowledge®, Core Knowledge Curriculum Series™, Core Knowledge History and Geography™, and CKSci™ are trademarks of the Core Knowledge Foundation. Bayou Bridges is a trademark of the Louisiana Department of Education.

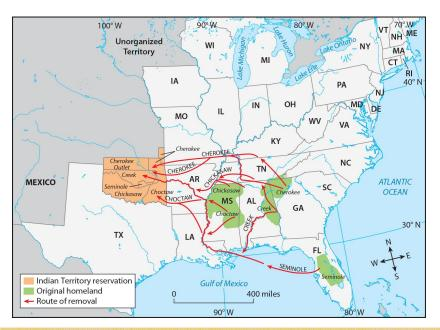
Trademarks and trade names are shown in this book strictly for illustrative and educational purposes and are the property of their respective owners. References herein should not be regarded as affecting the validity of said trademarks and trade names.



Canals such as the Erie Canal, completed in 1825, improved the movement of goods and people between the East and the West.








The Indian Removal Act of 1830 set the stage for the forced removal of Native Americans from their homes east of the Mississippi.





Between 1817 and 1858, the Seminole fought three wars against the U.S. government.






In 1838–39, thousands of Cherokee were forcibly marched from their homes to Indian Territory in what has become known as the Trail of Tears.



The 1851 Indian Appropriations Act created reservations where the United States pushed Native Americans to live.





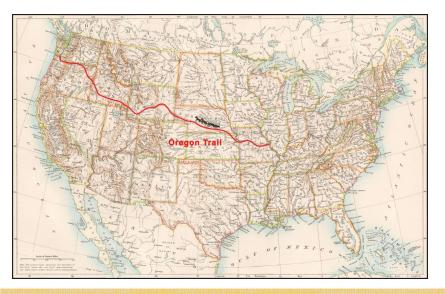
In 1836, Texas declared its independence from Mexico.





As a result of the Mexican-American War (1846–48), the United States acquired most of the present-day American Southwest.





Between the 1840s and 1860s, hundreds of thousands of people traveled west on the Oregon Trail.






In 1846–47, Mormon migrants traveled west from Illinois to the Great Salt Lake, where they established settlements that would later become the states of Utah and Idaho.




The 1848 discovery of gold in California led to a gold rush and an influx of new settlers to the region.





Invented in 1837, the telegraph revolutionized long-distance communication.







The transcontinental railroad was completed in May 1869.



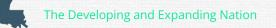


The 1862 Homestead Act encouraged westward migration by giving land to anyone who settled on it and farmed for at least five years.






By the 1820s and 1830s, industrialization had taken hold in the United States, and the country was dependent on many factory-produced goods.

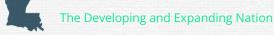





By 1850, the United States had roughly one hundred cities, located mostly in the North and Midwest.




Invented in 1793, the cotton gin made it possible for Southern planters to grow and sell enormous amounts of cotton and led to an increase in the number of enslaved workers.





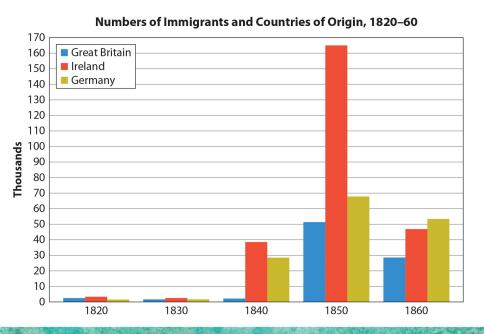
The invention of the multiple-effect evaporator in the 1830s improved the production of sugar, an important crop in Louisiana.





The invention of the steamboat in 1807 transformed river travel.





By 1860, more than one out of every eight people living in the United States were born somewhere else.



By 1852, approximately forty-five thousand Chinese immigrants had come to the United States. Many of them would later work on the railroad.

#### Subject Matter Expert

Dr. Christian S. Davis, Professor of History, James Madison University

#### Illustration and Photo Credits

African American Homesteaders, 1887 (b/w photo) / Butcher, Solomon D. (1856–1927) / American / Private Collection / Peter Newark American Pictures / Bridgeman Images: 16 BG/OLOU / Alamy Stock Photo: 18

Chinese workers helping construct the Central Pacific Railroad, completed 1869 (colour litho), American School, (19th century) / Private Collection / Peter Newark American Pictures / Bridgeman Images: 23

Chronicle / Alamy Stock Photo: 17

Construction derricks near Lockport, Erie Canal (coloured engraving), American School, (19th century) / Private Collection / Peter Newark Pictures / Bridgeman Images: 3

gameover / Alamy Stock Photo: 14

Glasshouse Images / Alamy Stock Photo: 8, 19

Hudson River Steamboat 'Clermont', 1858 (w/c on paper mounted on canvas), Witt, Richard Varick De (1800–68) / Collection of the New-York Historical Society, USA / Bridgeman Images: 21 North Wind Picture Archives / Alamy Stock Photo: 11

Osceola, Leader of the Seminoles during their war against the United States (engraving) / English School, (19th century) / English / Private Collection / © Look and Learn / Bridgeman Images: 6

Prospectors during the Californian Gold Rush of 1849 (colour litho) / American School, (19th century) / American / Private Collection / Peter Newark Western Americana / Bridgeman Images: 13

Reading Room 2020 / Alamy Stock Photo: 20

Salt Lake City in 1850, from 'American Pictures', published by The Religious Tract Society, 1876 (engraving), English School, (19th century) / Private Collection / Photo © Ken Welsh / Bridgeman Images: 12

The Siege of the Alamo, 6th March 1836, from Texas, an Epitome of Texas History, 1897', by William H. Brooker (engraving) (b&w photo), American School, (19th century) / Private Collection / Bridgeman Images: 9

Track-layers gang-building the Union Pacific Railroad through American wilderness, 1860s (b/w photo), American Photographer, (19th century) / Private Collection / Peter Newark American Pictures / Bridgeman Images: 15

Trail of Tears, forced relocation of the Cherokee Nation, 1836–1839 (colour litho) / Embleton, Ron (1930–88) / British / Private Collection / © Look and Learn / Bridgeman Images: 7

