Name	Date

Activity Page 1.1

Use with Chapter 1

Letter to Family

During the next few weeks, as part of our study of the Bayou Bridges Louisiana Social Studies Curriculum, your child will be learning about the thirteen colonies. They will learn about the differences between the three colonial regions, their similarities, and the role of slavery in each region.


In this unit, students will examine images, maps, and graphs that illustrate life in the thirteen colonies. They will study primary and secondary sources about the thirteen colonies and the slave trade. They will read what it was like to be a woman or a child in the colonial era. They will learn about the role of geography in shaping the culture of each colonial region. They will read about the start of the transatlantic slave trade and how slavery spread to North America.

As part of their exploration, students will learn about the Middle Passage and the lives of enslaved workers, both of which could be brutal experiences. This information is presented in a factual, ageappropriate way to foster complete and accurate understanding of historical events and their consequences.

Sometimes students have questions regarding how

the information they are learning relates to themselves and their own experiences. In such instances, we will encourage each student to discuss such topics with you. We recognize that the best place to find answers to those types of questions is with your family and the adults at home.

Please let us know if you have any questions.



Name	_ Date

Activity Page 1.2

Describe the artifact.

Use with Chapters 1–2

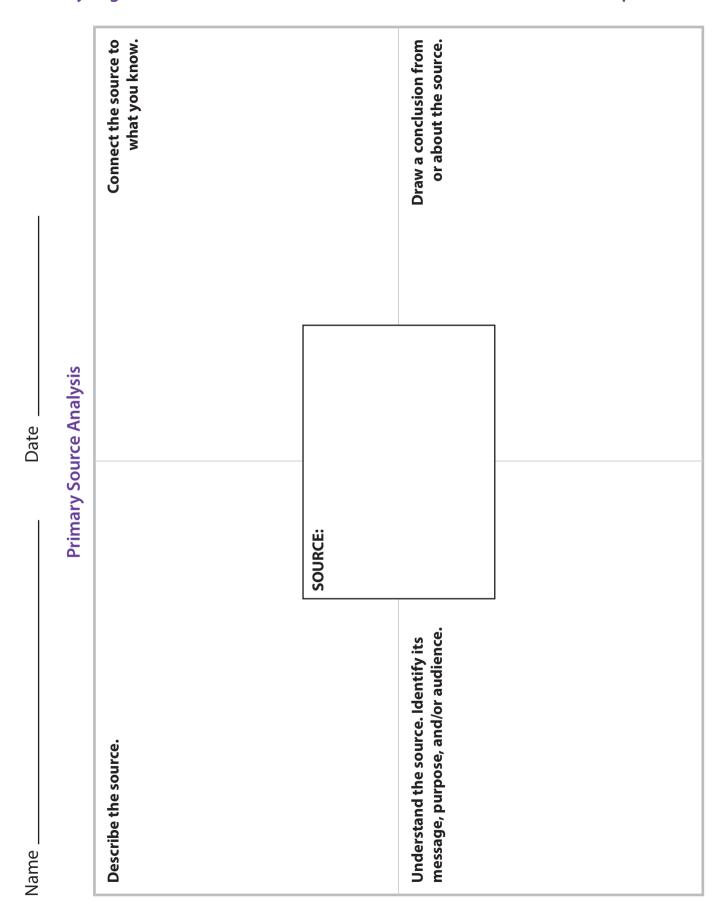
Artifact Study


1.	What type of object is it?
2.	Where is it from?
	When was it made?
	What color is it?
	What shape is it?
	What size is it?
	What is it made of?
Thi	nk about the artifact.
8.	What knowledge or experience was needed to create it?


9.	Why was it made? What is its purpose?


- 10. Could it have been made by one person, or did it require a group?
- 11. How has the artifact changed over time?


Nar	me	Date .	
Act	civity Page 1.2 (continued)		Use with Chapters 1–2
Thir	nk about context.		
12.	What do you know about the time and place th	e artifact was created	?
Dra	w a conclusion about the artifact.		




















Name			
Name			

Date _____

Activity Page 1.4

Use with Performance Task

Claims and Evidence

STATE THE REASON Why should someone agree with this claim?



STATE THE CLAIM *What opinion or position are you defending?*



IDENTIFY THE EVIDENCE What details from the text and sources support the reason?



RECOGNIZE A COUNTERCLAIM What different opinion or position might someone have? What argument might be used against you?

ANSWER THE COUNTERCLAIM *How will you disprove the counterclaim?*

Activity Page 1.5

Use with Chapter 1

The Thirteen Colonies



Name	Date

Activity Page 1.5 (continued)

Use with Chapter 1

1. Label the Atlantic Ocean.

2. Label the thirteen colonies:

Connecticut New Hampshire Rhode Island

Delaware New Jersey South Carolina

Georgia New York Virginia

Maryland North Carolina

Massachusetts Pennsylvania

3. Label the following cities:

Boston New York City Savannah

Charleston Philadelphia

Jamestown Plymouth

4. Shade the three colonial regions. Use a different color for each region. Add the colors you use to the key.

Middle colonies

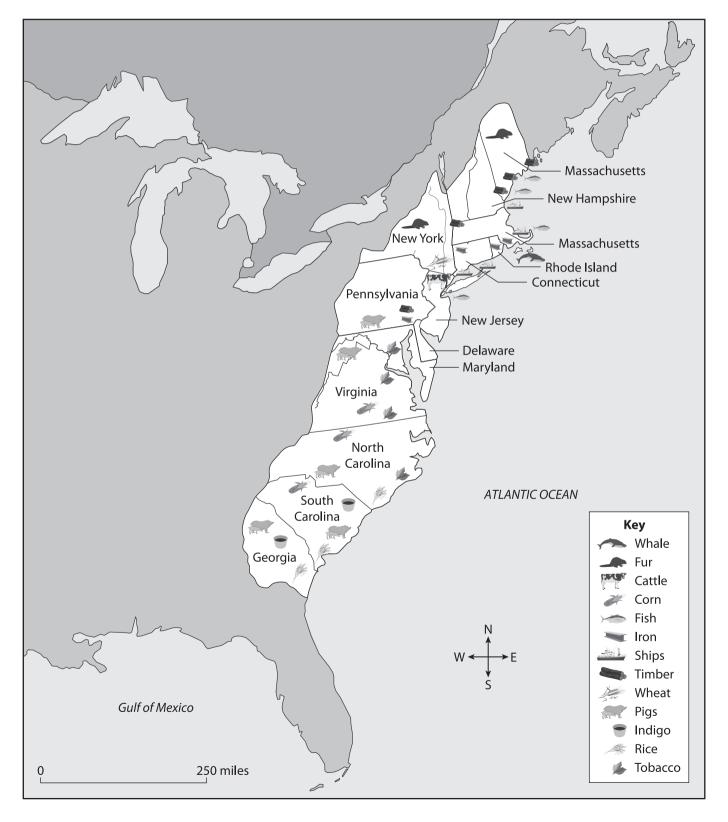
New England colonies

Southern colonies

Activity Page 1.6

Use with Chapter 1

Resources in the Thirteen Colonies



Na	me	Date	
Ac	tivity Page 1.6 (continued)		Use with Chapter 1
1.	What does this map show?		
2.	What resource was found only in New England?		
3.	What New England resource helped the shipping ind	lustry?	
4.	Which resources found in New England could not be	found in the South	nern colonies?
5.	Which Middle colonies resource could not be found i	in the Southern col	onies?
6.	Which resources were found only in the Southern col	lonies?	
7.	What is the reason certain resources were found only	/ in the Southern co	blonies?

Name	Date

Activity Page 2.1

Use with Chapter 2

Domain Vocabulary: Chapters 1–2

For each word, write the letter of the definition.

 1.	secular	a)	private ownership of people
2.	Parliament	b)	a group of people that makes laws
		c)	goods transported by ship, plane, or truck
 3.	Protestant	d)	not religious
 4.	buffer zone	e)	the ability of people to rule themselves and make their own laws
 5.	denomination	f)	a person who owes money
 6.	debtor	g)	describing a Christian church that separated from the Catholic Church
 7.	chattel slavery	h)	areas around the equator that remain warm all year
 8.	self-government	i)	a neutral area that separates rival nations or factions
9.	inhumane	j)	a branch of a religion
 10		k)	to control or place limits on
 10.	representative	I)	cruel, lacking mercy
 11.	cargo	m)	in Great Britain, a group made up of representatives and the king or queen that makes the laws for the country
 12.	assembly	n)	a person who speaks or acts for someone else
 13.	tropical latitudes	o)	to gain possession of
 14.	regulate	p)	describing a person who owns and cultivates a small farm
 15.	yeoman		
 16.	procure		

Assessment: Chapter 1—The Thirteen Colonies

A. On your own paper, write the letter(s) that provide(s) the best answer.

Use the chart to answer questions 1, 2, and 3.

New England Colonies	Middle Colonies	Southern Colonies

- 1. Which detail belongs in the New England Colonies column? (6.4, 6.9.c)
 - a) built wagons
 - **b)** grew cash crops
 - c) did fishing and whaling
 - d) had a variety of fruits and vegetables
 - e) had fertile soil that led to the development of farming
- 2. Which details belong in the Middle Colonies column? Select the **two** correct answers. (6.4, 6.9.c)
 - a) had fertile soil that led to the development of farming
 - **b)** had the highest number of free African Americans
 - c) had the lowest number of enslaved people
 - d) enslaved the most African Americans
 - e) did fishing and whaling
- 3. Which details belong in the Southern Colonies column? Select the **two** correct answers. (6.4, 6.9.c)
 - a) had mild winters
 - **b)** had long, cold winters
 - c) had hot climate year-round
 - d) had a long coastline and natural harbors for trade and shipbuilding
 - e) had fertile soil that led to the development of farming

40 COLONIAL AMERICA

- **4.** What important idea from the Magna Carta influenced the colonists? (6.11.a)
 - a) Parliament could make decisions about taxes and spending.
 - **b)** Town meetings ensured everyone could participate.
 - c) People had the right to gather peacefully.
 - **d)** The king was not above the law.
- **5.** Why was the colony of Georgia founded? Select the **two** correct answers. **(6.9.h)**
 - a) to make money for a joint-stock company
 - **b)** to give English Catholics religious freedom
 - c) to give prisoners and debtors a fresh start
 - **d)** to serve as a buffer zone against Spanish territory
 - e) to reward James Oglethorpe for his service to the king
- **6.** Fertile soil benefited which colony the most? (6.9.c)
 - a) Massachusetts
 - **b)** Rhode Island
 - c) Connecticut
 - d) South Carolina

Use the map to answer questions 7 and 8.



- 7. In which region did Native American groups such as the Massachusett and Mohegan live?
 - a) Middle colonies
 - **b)** Ohio River valley
 - c) Southern colonies
 - d) New England colonies
- 8. Which of these states were part of the Middle colonies? Select the **two** correct answers. (6.5)
 - a) Georgia
 - **b)** Massachusetts
 - c) New Jersey
 - d) Pennsylvania
 - e) Rhode Island
 - f) South Carolina

42 COLONIAL AMERICA

- **9.** How did the Middle colonies differ from New England? (6.9.c)
 - a) The Middle colonies were more religiously tolerant than New England.
 - **b)** The Middle colonies were less religiously tolerant than New England.
 - c) The Middle colonies had more forested land than New England.
 - **d)** The Middle colonies had less forested land than New England.
- **10.** Use the excerpt from the journal of Sarah Kemble Knight to answer the question.

"They are governed by the same laws as we in Boston, or little differing, throughout this whole colony of Connecticut. And much the same way of church government, and many of them good, sociable people, and I hope religious too: but a little too much independent in their principles, and, as I have been told, were formerly in their zeal very rigid in their administrations towards such as their laws made offenders, even to a harmless kiss or innocent merriment among young people. Whipping being a frequent and counted an easy punishment, about which as other crimes, the judges were absolute in their sentences."

What does this reveal about the New England colonies? (6.6.a, 6.6.b, 6.9, 6.9.c, 6.9.g)

- a) Laws were not always enforced.
- **b)** Boston and Connecticut had different laws.
- c) People were treated harshly if they broke laws.
- **d)** Whipping was occasionally used as a punishment.

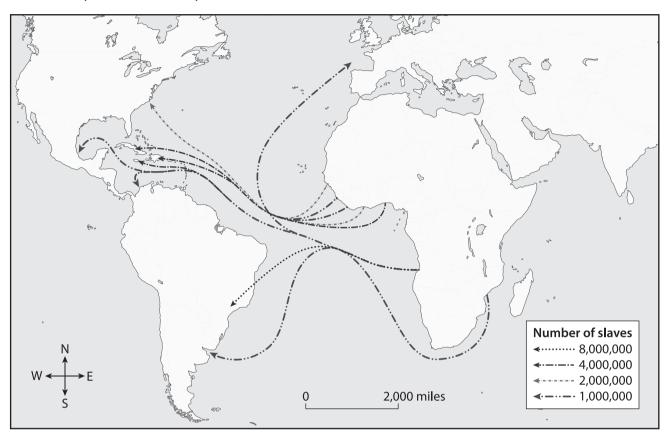
B. On your own paper, write a well-organized paragraph in response to the following prompt:

Choose one of the colonial regions, and describe its geography, economy, and society. **(6.9.c, 6.9.e, 6.9.g)**

Assessment: Chapter 2—The Institution of Slavery in North America

A. On your own paper, write the letter(s) that provide(s) the best answer.

1. Use the map to answer the question.



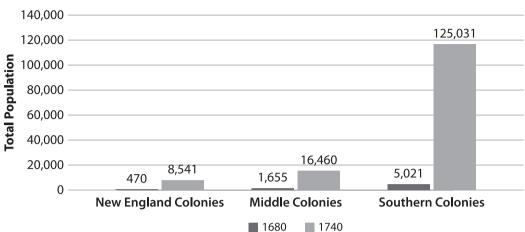
Where were the greatest number of enslaved persons sent? (6.5, 6.9.f)

- **a)** Africa
- **b)** Europe
- c) North America
- d) South America

44 COLONIAL AMERICA

2. Use the chart to answer the question.

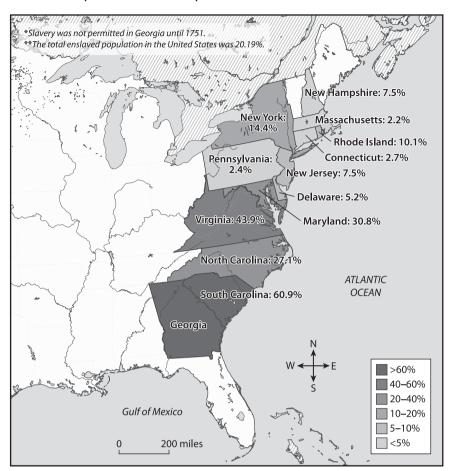




Which statement explains the pattern shown on the graph? (6.4, 6.9.f)

- a) The Middle colonies opposed the practice of slavery.
- **b)** Queen Anne overturned Pennsylvania's ban on slavery.
- c) The Southern colonies had a plantation economy that relied on enslaved labor.
- **d)** The New England colonies grew wealthy from the slave trade.

3. Use the map to answer the question.



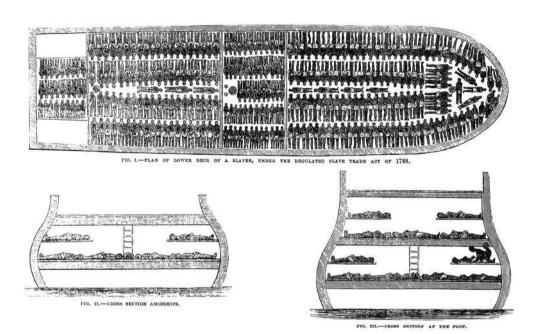
Which colonies had the highest percentage of enslaved persons? Select the **two** correct answers. **(6.5, 6.9.f)**

- a) Virginia
- b) Georgia
- c) Delaware
- d) North Carolina
- e) South Carolina
- **4.** How did enslaved workers resist slavery? Select the **three** correct answers. **(6.4, 6.9.f)**
 - a) They broke tools.
 - **b)** They refused to speak.
 - c) They organized rebellions.
 - **d)** They attempted to escape.
 - e) They learned to read and write.
 - f) They purchased their own freedom.

46 COLONIAL AMERICA

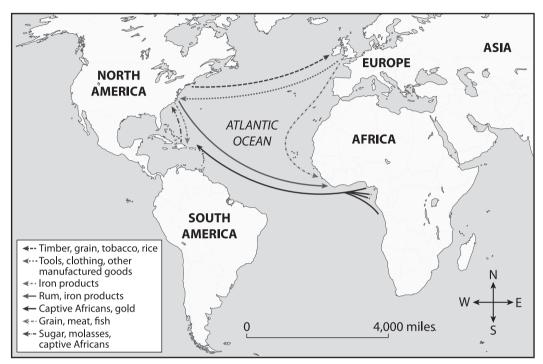
Use the excerpt from Olaudah Equiano's description of the Middle Passage and the diagram of the slave ship to answer questions 5 and 6.

"The stench of the hold while we were on the coast was so intolerably loathsome, that it was dangerous to remain there for any time, and some of us had been permitted to stay on the deck for the fresh air; but now that the whole ship's cargo were confined together, it became absolutely pestilential. The closeness of the place, and the heat of the climate, added to the number in the ship, which was so crowded that each had scarcely room to turn himself, almost suffocated us. This produced copious perspirations, so that the air soon became unfit for [breathing]. . . . This wretched situation was again aggravated by the galling of the chains, now become insupportable."



- **5.** Why did enslaved Africans have little space for themselves while traveling on the ship that Equiano describes? **(6.6, 6.6.a, 6.9.f)**
 - a) The ship was packed tightly with other slaves.
 - **b)** Slaves were not allowed to breathe fresh air.
 - **c)** The odors on the ship were terrible.
 - **d)** It was extremely hot on the ship.
- 6. How does the diagram of the ship support Equiano's description of the ship? (6.6, 6.6.a, 6.6.b, 6.9.f)
 - a) It shows that the ship had many levels.
 - **b)** It shows how strong the smell was.
 - c) It shows that some people were allowed on the deck.
 - **d)** It shows that many people were confined in a small space.

- 7. Who were the first Europeans involved in the Atlantic slave trade? (6.9.f, 6.9.h)
 - a) Dutch
 - **b)** English
 - c) Spanish
 - **d)** Portuguese
- **8.** Use the map to answer the question.



Which of these products was bought and sold in the triangular trade? (6.9.f, 6.9.h)

- a) gunpowder
- **b**) rum
- c) salt
- d) wine
- **9.** Why was demand for enslaved workers lower in New England than in the Southern colonies? (6.9.f)
 - a) Quakers opposed slavery.
 - **b)** Slavery had been outlawed.
 - **c)** Growing conditions were poor.
 - **d)** The slave trade did not reach New England.
- **10.** How did enslaved Africans create an African American culture? (6.1, 6.2, 6.3, 6.9.f)
 - a) They shared folktales with one another.
 - **b)** They practiced the religions of their ancestors.
 - **c)** They sang African music and did African dances.
 - d) They combined elements from Africa and their new home.

48 COLONIAL AMERICA

B. On your own paper, write a well-organized paragraph in response to the following prompt:

The Middle Passage was a terrible, dehumanizing experience. Support this claim with evidence from the chapter. (6.7, 6.7.a, 6.7.c, 6.9.f)

Name	Date

Performance Task Activity: Colonial America

The thirteen colonies developed into three distinct regions, but still had some similarities. At the same time, slavery took root and spread in North America. Think about what you read about the regions and the development of slavery in North America, and then prepare and give a presentation in response to this prompt:

To what extent were the three colonial regions similar and different? Make a claim and support it using evidence from the unit.

Activity Page

Use the Claims and Evidence Activity Page (AP 1.4) and the lines below to take notes and organize your thoughts. Remember to include details from the chapters and primary sources in *Colonial America*, as well as from the sources and resources in the unit activities.

AP 1.4	primary sources in <i>Colonial America</i> , as well as from the sources and resources in the unit activities.