Name	Date
------	------

### **Activity Page 1.1**


### **Use with Chapter 1**

### **Letter to Family**

During the next few weeks, as part of our study of the Bayou Bridges Louisiana Social Studies program, your child will be learning about the world we live in. They will learn about the different places people live, from houses and apartments to neighborhoods, communities, and countries. They will learn how to use maps and globes. They will explore different regions and features of Louisiana and the United States. They will learn about ways people interact with their environment and identify how landforms affect the way people live.

Sometimes students have questions regarding how the information they are learning relates to themselves and their own experiences. In such instances, we will encourage each student to discuss such topics with you. We recognize that the best place to find answers to those types of questions is with your family and the adults at home.

Please let us know if you have any questions.

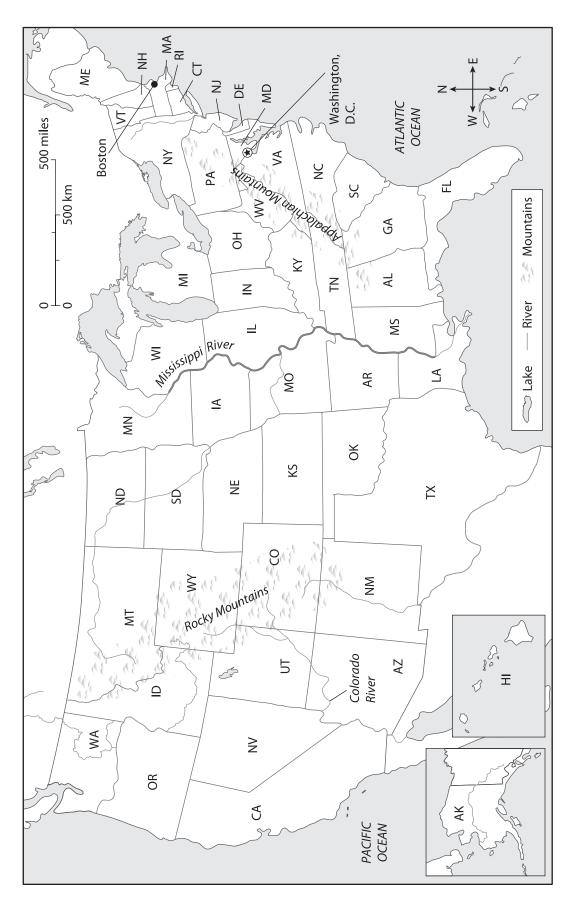


Name	Date	
Activity Page 1.2		Use with Chapter 1
Where Do I Live	?	

TEACHER RESOURCES 75

Map of the United States

Date .



Name .

### **Activity Page 3.1**

### **Use with Chapter 3**

## **Map of North America**



### **Chapter 1 Assessment: Where People Live**

1. What state do you live in? (K.18)

2. What country do you live in? (K.18)

a) Louisianab) Coloradoc) California

a) Mexico

c) suburb

**b)** the United States

Make sufficient copies of the Student Answer Sheet for each student; see pages 61–63 of this Teacher Guide. Read each sentence or question aloud with the answer choices. Instruct students to point to each picture on the answer sheet as you read the choice aloud. Read the question or sentence and answer choices aloud a second time, and tell students to circle the picture that shows the correct answer.

	c)	Canada
3.	Wł	nat is the name of a large landform that rises high into the sky? (K.19)
	a)	mountain
	b)	coast
	c)	lake
4.	Wł	nere does the land meet the ocean? (K.19)
	a)	countryside
	b)	hill
	c)	coast
5.	Wł	nich of these is completely surrounded by water? (K.19)
	a)	island
	b)	river
	c)	lake
6.	Wł	nat area has the most buildings and people? (K.21)
	a)	countryside
	b)	city


TEACHER RESOURCES 59

- 7. Which is a busy place with lots of people, tall buildings, and traffic? (K.21)
  - a) city
  - **b)** neighborhood
  - c) farm
- **8.** What would a person do to stay warm when it is cold? (K.22)
  - a) build a fire
  - **b)** swim
  - **c)** wear cool clothes

60 EXPLORING OUR WORLD

62

## Chapter 1 Assessment Student Answer Sheet: Where People Live



### **Chapter 2 Assessment: Finding Your Way Around**

What shape is Earth? (K.18)

Make sufficient copies of the Student Answer Sheet for each student; see pages 65–66 of this Teacher Guide. Read each sentence or question aloud with the answer choices. Instruct students to point to each picture on the answer sheet as you read the choice aloud. Read the question or sentence and answer choices aloud a second time, and tell students to circle the picture that shows the correct answer.

	a)	square
	b)	round
	c)	triangular
2.	On	what continent do you live? (K.18)
	a)	Africa
	b)	North America
	c)	Australia
3.	Но	w many continents are there? (K.19)
	a)	five
	b)	seven
	c)	ten
4.	A s	mall picture used on a map to show us where things are is called a (K.18)
	a)	photo
	b)	symbol
	c)	drawing
5.	Wh	nat is a round model of the world called? (K.18)
	a)	globe
	b)	map
	c)	country
6.	Wh	nich symbol represents coal? (K.19)
	a)	the cart
	b)	the tower
	c)	the tree

64 EXPLORING OUR WORLD

### **Chapter 3 Assessment: Exploring the United States**

Make sufficient copies of the Student Answer Sheet for each student; see pages 68-70 of this

•	• •							
Teacher Guide. Read each sentence or question a	aloud with the answer choices. Instruct students							
to point to each picture on the answer sheet as you read the choice aloud. Read the question								
or sentence and answer choices aloud a second time, and tell students to circle the picture that								
					shows the correct answer.			
4 144 1 1 1 1 1 1 1 1 1 1 1 1 1 1 1 1 1								

- Where is the United States located? (K.18)
  - a) South America
  - **b)** North America
  - c) Africa
- **2.** What can you find in New England? (K.19)
  - a) mountains
  - **b)** deserts
  - c) coastlines
- 3. Which statement describes the Midwest? (K.19, K.20, K. 21)
  - a) It has lots of fishing villages.
  - **b)** It has lots of farms.
  - c) It has lots of mountains.
- **4.** What is the capital of the United States? (K.21)
  - a) Miami
  - **b)** Dallas
  - c) Washington, D.C.
- **5.** What is the weather like in Florida? (K.22)
  - a) warm
  - **b)** cold
  - **c)** rainy
- **6.** Where can people boat and fish? (K.20)
  - a) mountains
  - **b)** rivers
  - c) farms
- 7. Where do the Navajo live? (K.19, K.20)
  - a) farms
  - **b)** the desert
  - c) mountains

**TEACHER RESOURCES** 67 Date\_

# Chapter 3 Assessment Student Answer Sheet: Exploring the United States







<u>.</u>



ë