

A Place Called Louisiana

Timeline Cards



This work is licensed under a Creative Commons Attribution-NonCommercial-ShareAlike 4.0 International License.

You are free:

to Share—to copy, distribute, and transmit the work to Remix—to adapt the work

Under the following conditions:

Attribution—You must attribute the work in the following manner:

This work is based on an original work of the Core Knowledge® Foundation (www.coreknowledge.org) and the additions from the Louisiana Department of Education, made available through licensing under a Creative Commons Attribution-NonCommercial-ShareAlike4.0 International License. This does not in any way imply that the Core Knowledge Foundation or the Louisiana Department of Education endorses this work.

Noncommercial—You may not use this work for commercial purposes.

Share Alike—If you alter, transform, or build upon this work, you may distribute the resulting work only under the same or similar license to this one.

With the understanding that:

For any reuse or distribution, you must make clear to others the license terms of this work. The best way to do this is with a link to this web page:

https://creativecommons.org/licenses/bv-nc-sa/4.0/

Copyright © 2024 the Louisiana Department of Education for the additions to CKHG and the Core Knowledge Foundation for its predecessor work CKHG.

www.coreknowledge.org

All Rights Reserved.

Core Knowledge®, Core Knowledge Curriculum Series™, Core Knowledge History and Geography™, and CKSci™ are trademarks of the Core Knowledge Foundation. Bayou Bridges is a trademark of the Louisiana Department of Education.

Trademarks and trade names are shown in this book strictly for illustrative and educational purposes and are the property of their respective owners. References herein should not be regarded as affecting the validity of said trademarks and trade names.

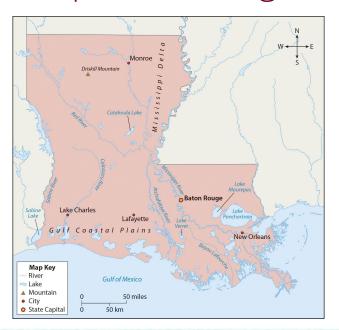


Maps are pictures or drawings that show us where things are.

Framing Question: How can maps help us?



A Place Called Louisiana



Symbols are used to show important information on a map. A map key tells us what the symbols mean.



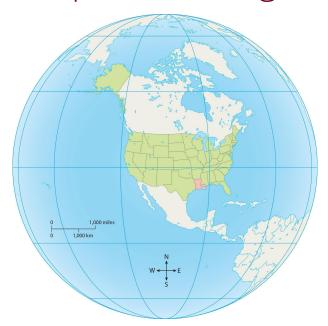


A compass rose points out the four main directions on a map.



There are seven continents and five oceans on Earth.





The United States is a country on the continent of North America.





Louisiana is part of the United States.

Framing Question: What are the features of Louisiana's geography?



A Place Called Louisiana



Louisiana has sixty-four parishes.

Framing Question: What are the features of Louisiana's geography?





Louisiana has many important natural resources, such as wood, water, fish, and oil.

Framing Question: What are the features of Louisiana's geography?






Louisiana is made up of seven different regions.

Framing Question: What are the features of Louisiana's geography?





The people of Louisiana have learned to adapt to their environment in many ways.

Framing Question: What are the features of Louisiana's geography?



Subject Matter Expert

Dr. Mark G. Spencer, Professor of History, Brock University

Illustration and Photo Credits

LightField Studios Inc. / Alamy Stock Photo: 3 robertharding / Alamy Stock Photo: 12 Siegfried Schnepf / Alamy Stock Photo: 10