Name	Date

Activity Page 1.1

Use with Chapter 1


Letter to Family

During the next few weeks, as part of our study of the Bayou Bridges Louisiana Social Studies program, your child will be learning about maps and the state of Louisiana. They will learn about the functions and features of maps. They will also learn about the geography of our state.

In this unit, students will discover how maps help us learn about the world. They will explore Louisiana's natural resources and regions. They will learn about how people in Louisiana adapt to their environment and prepare for natural disasters, such as hurricanes and floods.

Sometimes students have questions regarding how the information they are learning relates to themselves and their own experiences. In such instances, we will encourage each student to discuss such topics with you. We recognize that the best place to find answers to those types of questions is with your family and the adults at home.

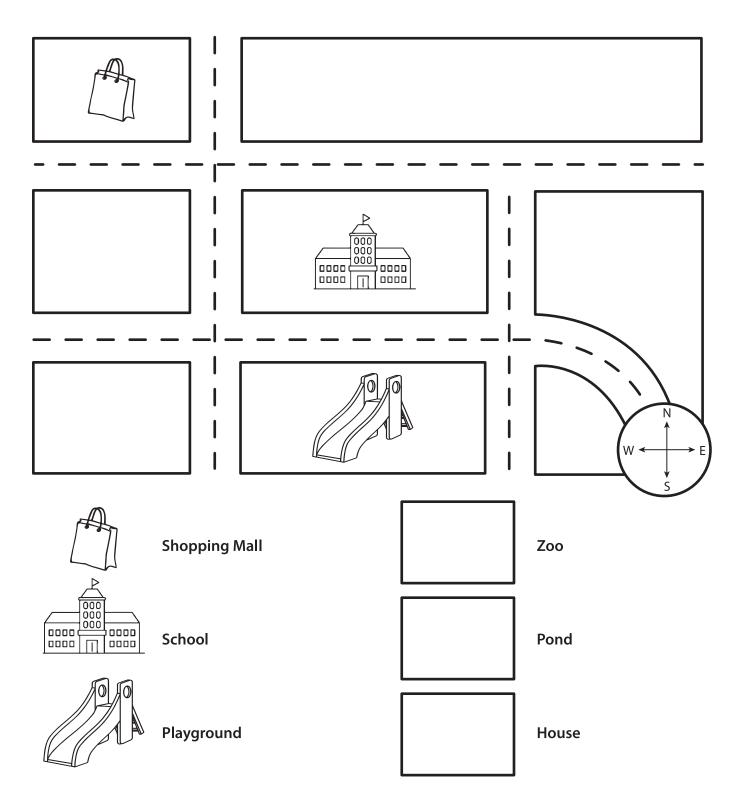
Please let us know if you have any questions.



Activity Page 1.2

Use with Chapter 1


Understanding Map Keys



Activity Page 2.1

Use with Chapter 2

Natural Resources of Louisiana



Activity Page 2.2

Use with Chapter 2

Regions of Louisiana

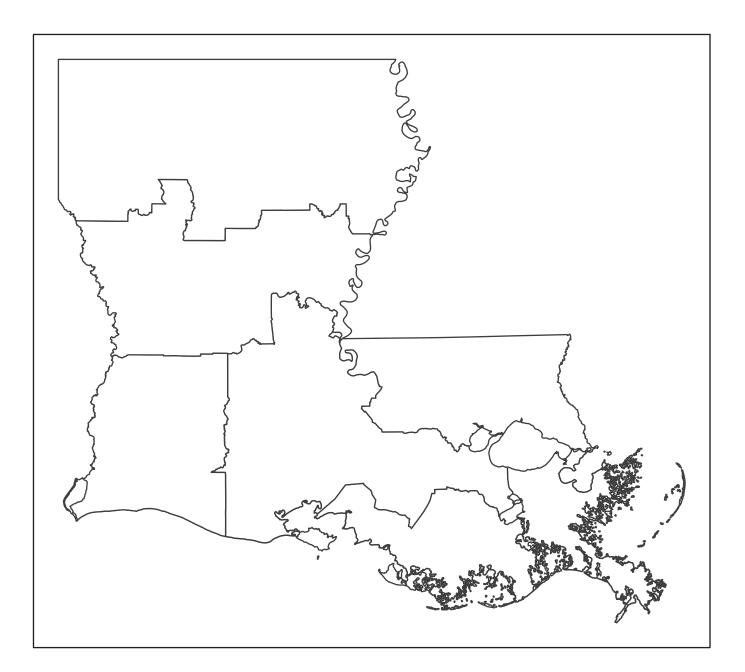


Date _____

Activity Page 2.3

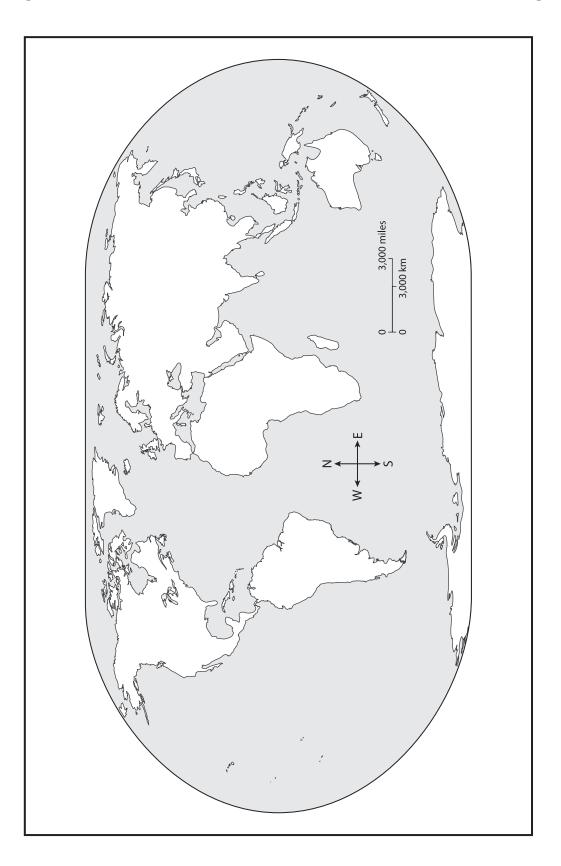
Use with Chapter 2

My Region



Activity Page CA.1

Use with Culminating Activity

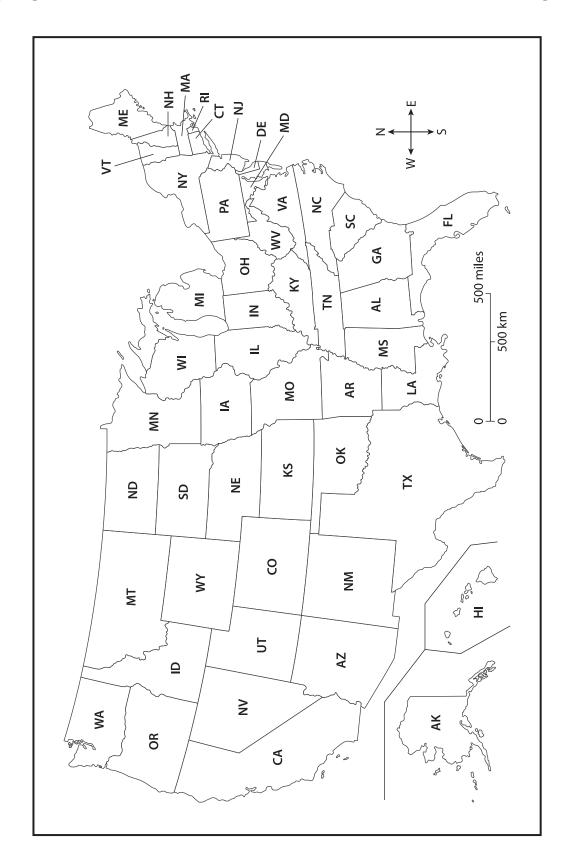


Where I Live

live in

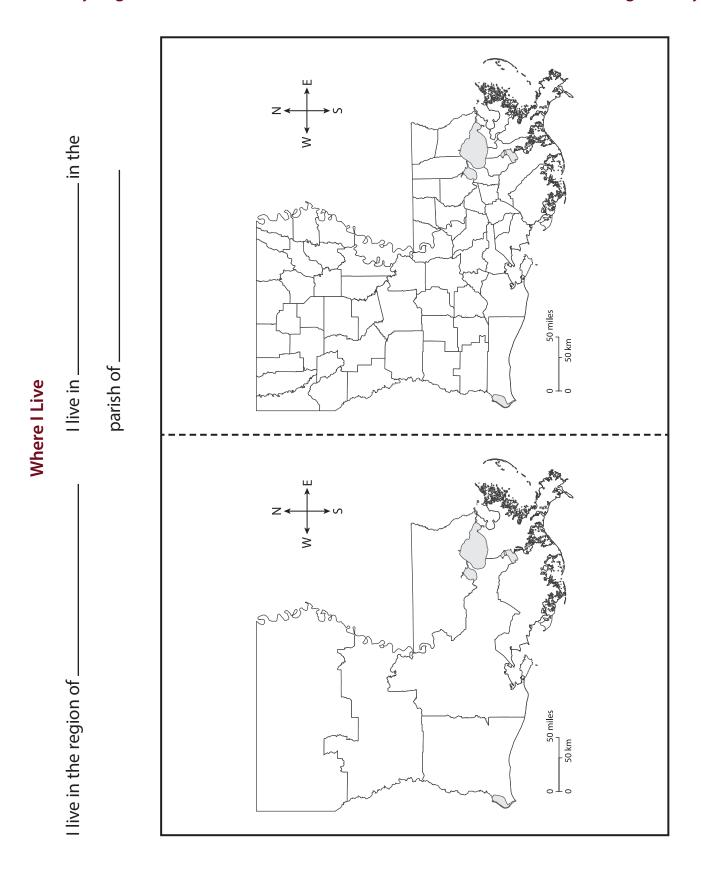
Activity Page CA.1 (continued)





Activity Page CA.1 (continued)

Use with Culminating Activity



Chapter 1 Assessment: Using Maps

Make sufficient copies of the Student Answer Sheet for each student; see pages 54–55 of this Teacher Guide. Read each sentence or question aloud with the answer choices. Instruct students to point to each picture on the answer sheet as you read the choice aloud. Reread the question or sentence and answer choices aloud a second time, and tell students to circle the picture that shows the correct answer.

	1.	How many continents are on Earth?	(1.24)	.)
--	----	-----------------------------------	--------	----

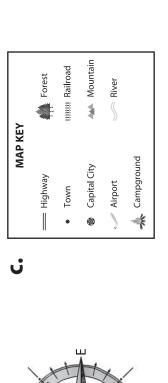
- a) five
- **b**) six
- c) seven
- 2. Which part of the map tells about direction? (1.24)
 - a) the symbols
 - **b)** the compass rose
 - c) the map key
- **3.** What continent is the United States on? (1.26)
 - a) South America
 - **b)** North America
 - c) Asia
- **4.** What part of the map tells what the symbols mean? (1.24)
 - a) the scale
 - **b)** the compass rose
 - c) the map key
- **5.** What continent is Louisiana a part of? (1.25)
 - a) South America
 - **b)** North America
 - c) Africa

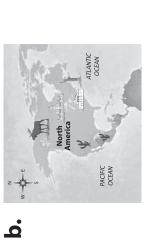
Chapter 1 Assessment Student Answer Sheet: Using Maps


. ë

.

ë









54

Chapter 2 Assessment: Louisiana's Geography

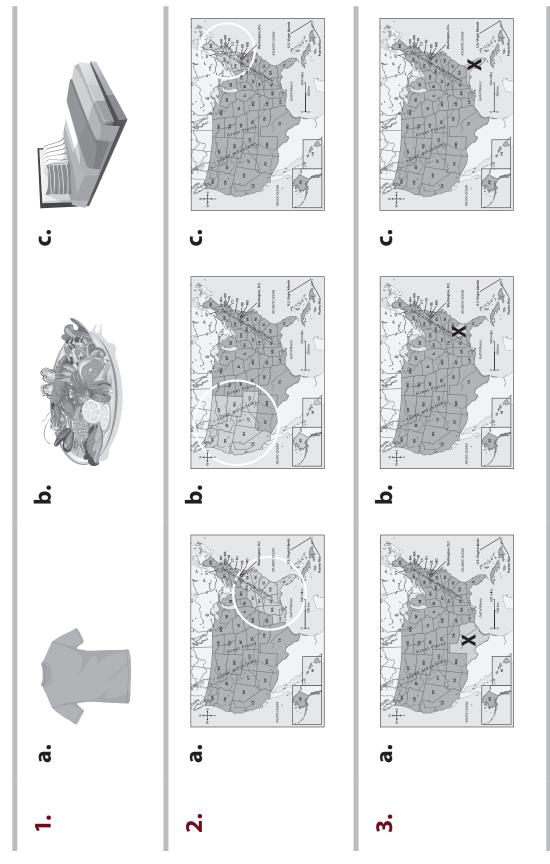
Make sufficient copies of the Student Answer Sheet for each student; see pages 58–60 of this Teacher Guide. Read each sentence or question aloud with the answer choices. Instruct students to point to each picture on the answer sheet as you read the choice aloud. Reread the question or sentence and answer choices aloud a second time, and tell students to circle the picture that shows the correct answer.

1.	What is timber used for?	(1.23)
	What is tillibel asea for.	(/

- a) making clothes
- b) feeding people
- c) building furniture
- 2. What part of the United States in Louisiana in? (1.24)
 - a) southeastern
 - **b)** western
 - c) northern
- **3.** Which state borders Louisiana? (1.25)
 - a) Texas
 - b) Georgia
 - c) Florida
- **4.** What is an area of local government in Louisiana called? (1.26)
 - a) a capital
 - **b)** a parish
 - **c)** a region
- 5. In which region is Louisiana's capital, Baton Rouge, located? (1.27)
 - a) North Louisiana
 - **b)** Florida Parishes
 - c) Greater New Orleans
- **6.** What is a type of wetland where the ground is covered with water for part of the day or year-round? (1.28)
 - a) marsh
 - **b)** forest
 - **c)** prairie
- 7. What is one way Louisianans adapt to the many rivers in their environment? (1.29)
 - a) They dig wells.
 - **b)** They build bridges.
 - **c)** They plant trees.

- **8.** What is one way Louisianans prepare for hurricanes and floods? (1.30)
 - **a)** They transport timber.
 - **b)** They build bridges.
 - c) They build houses on stilts.

Chapter 2 Assessment Student Answer Sheet: Louisiana's Geography



Chapter 2 Assessment Student Answer Sheet: Louisiana's Geography

